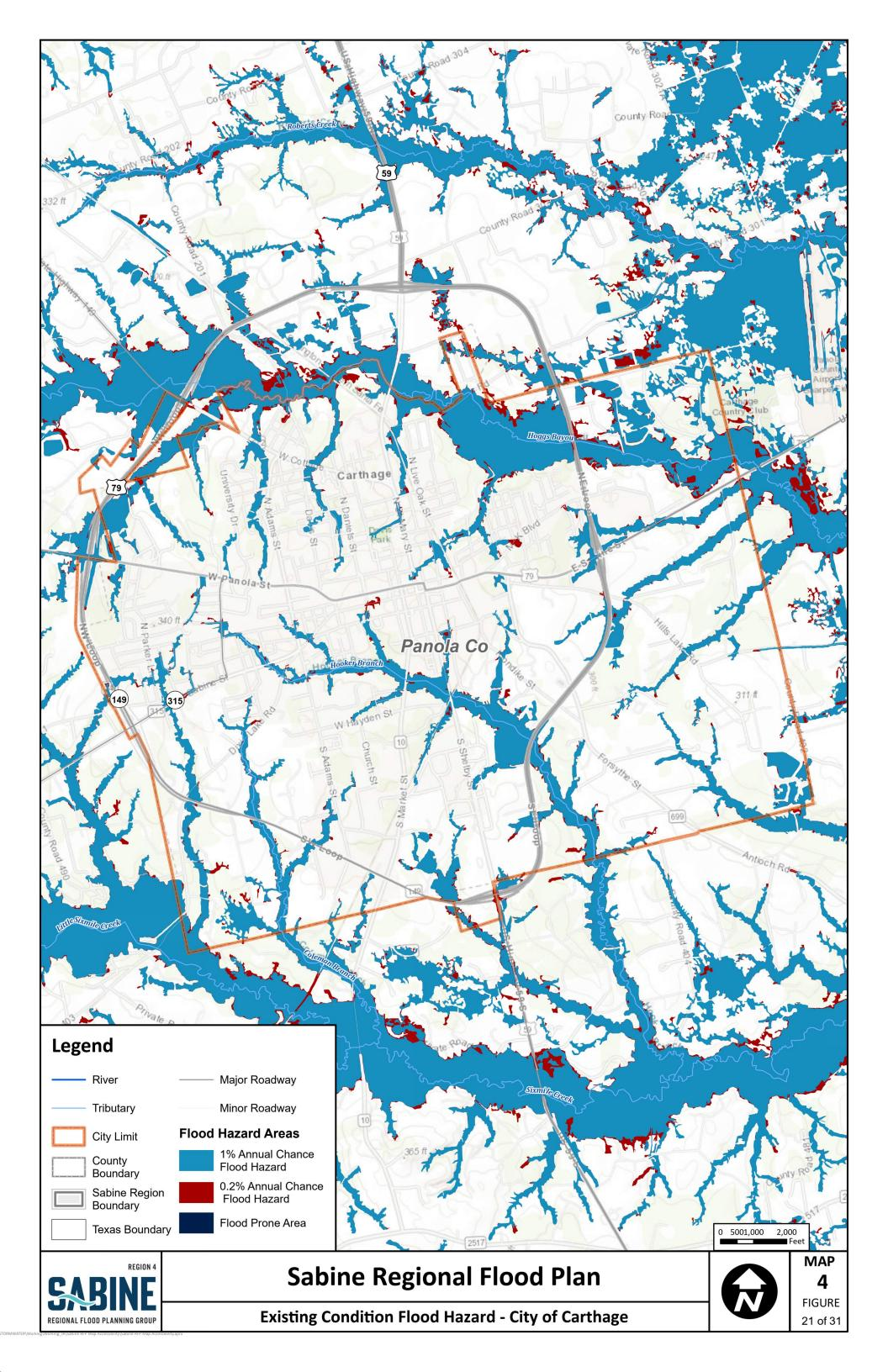
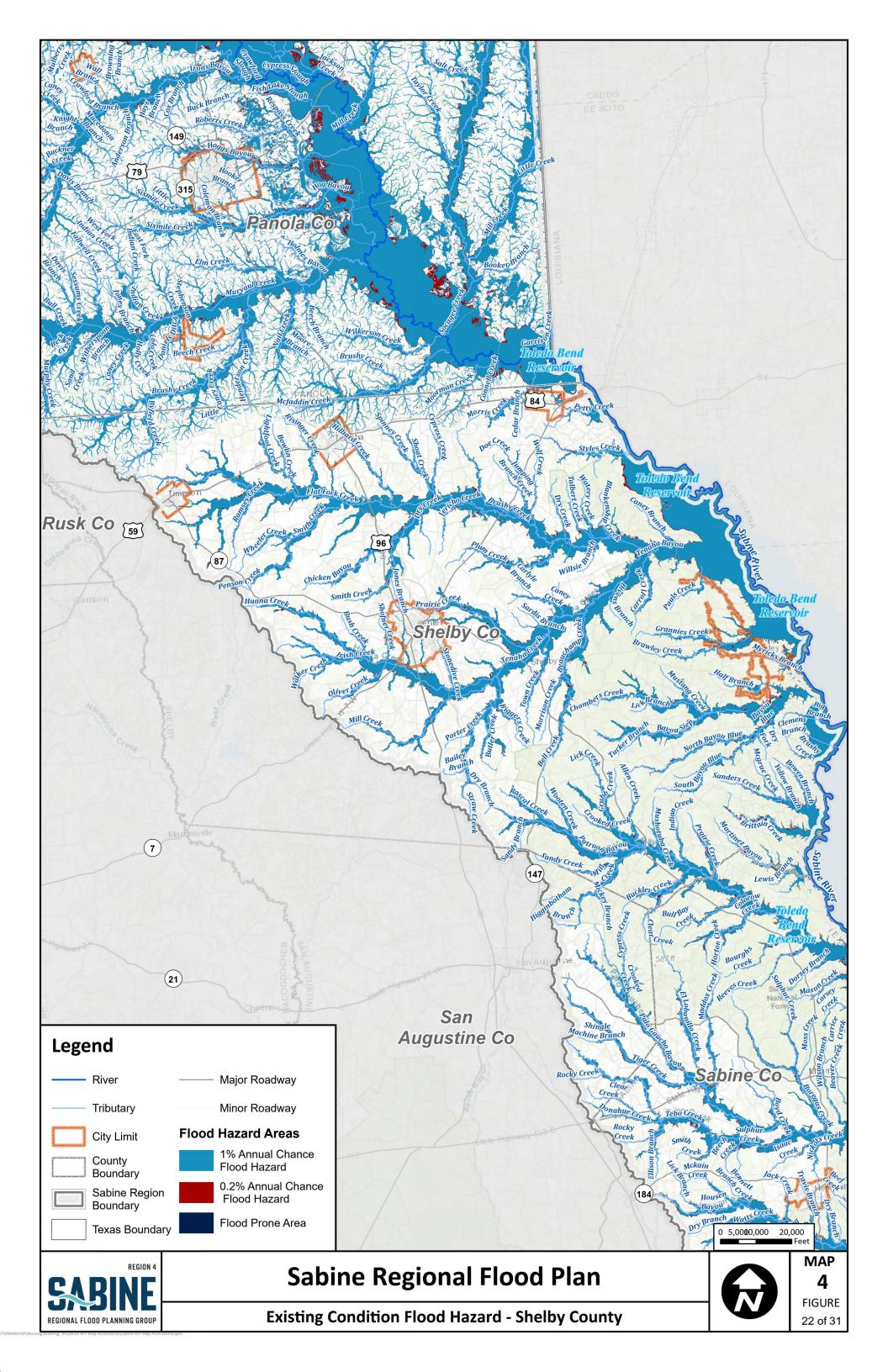
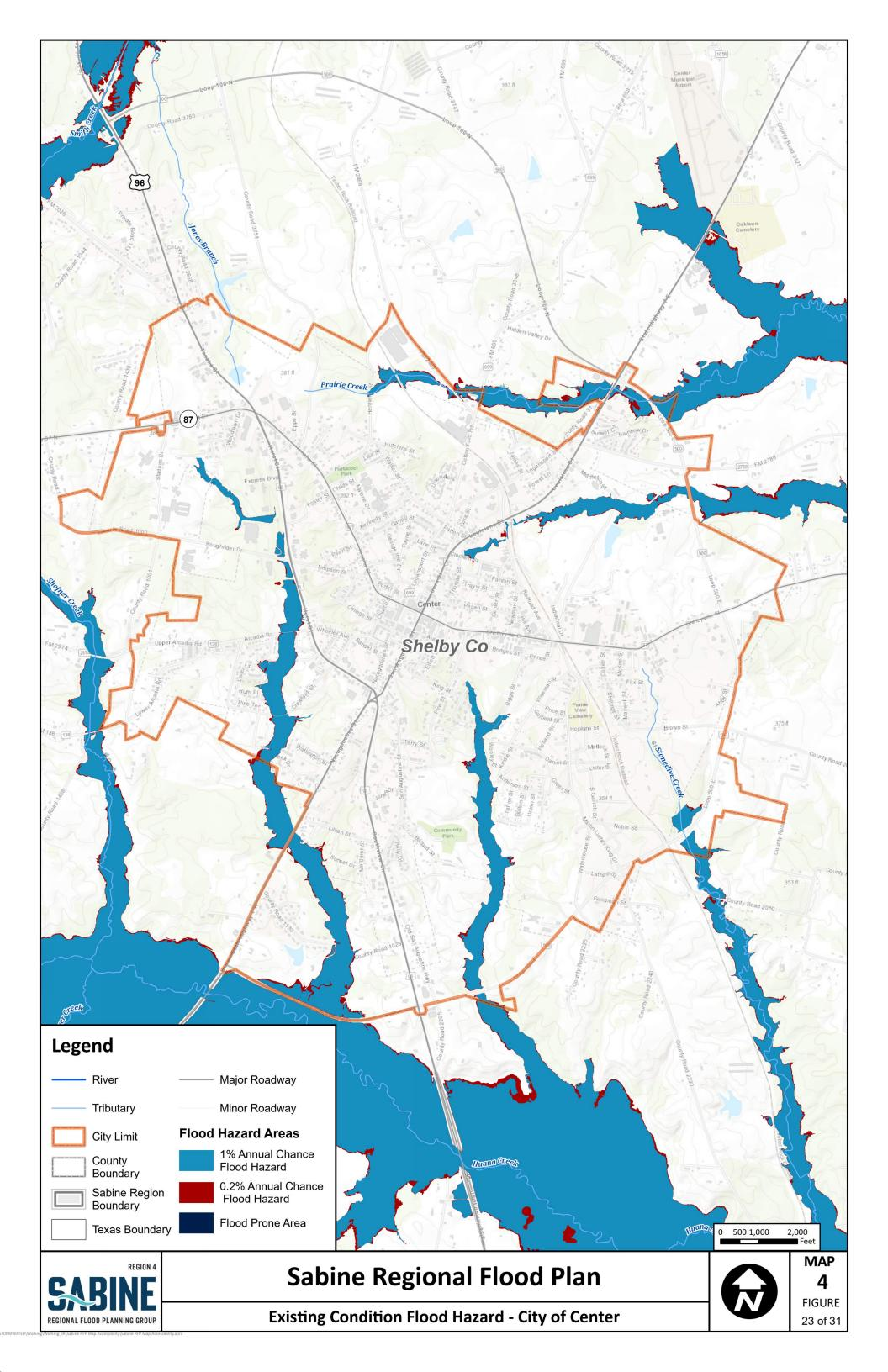
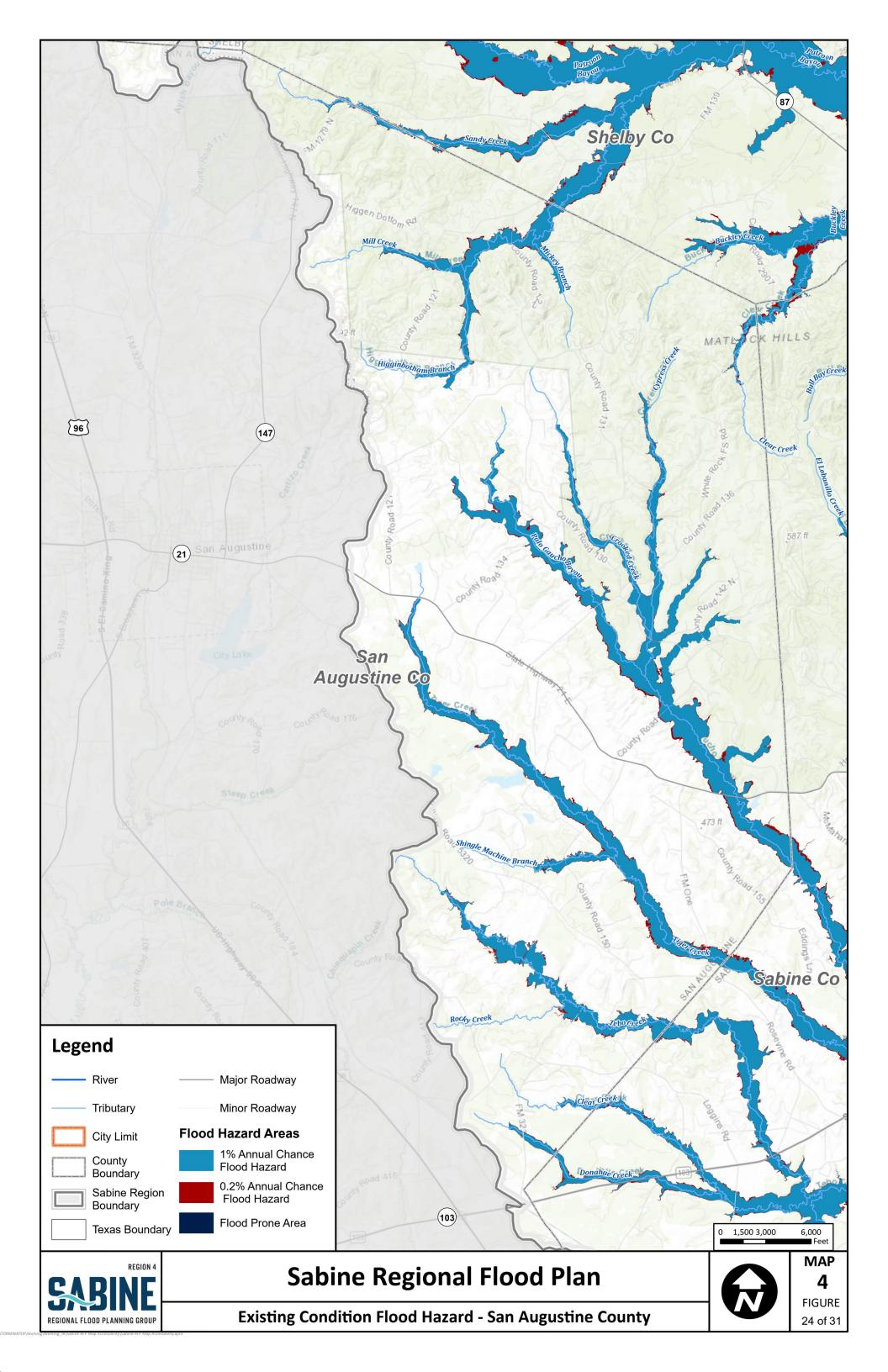
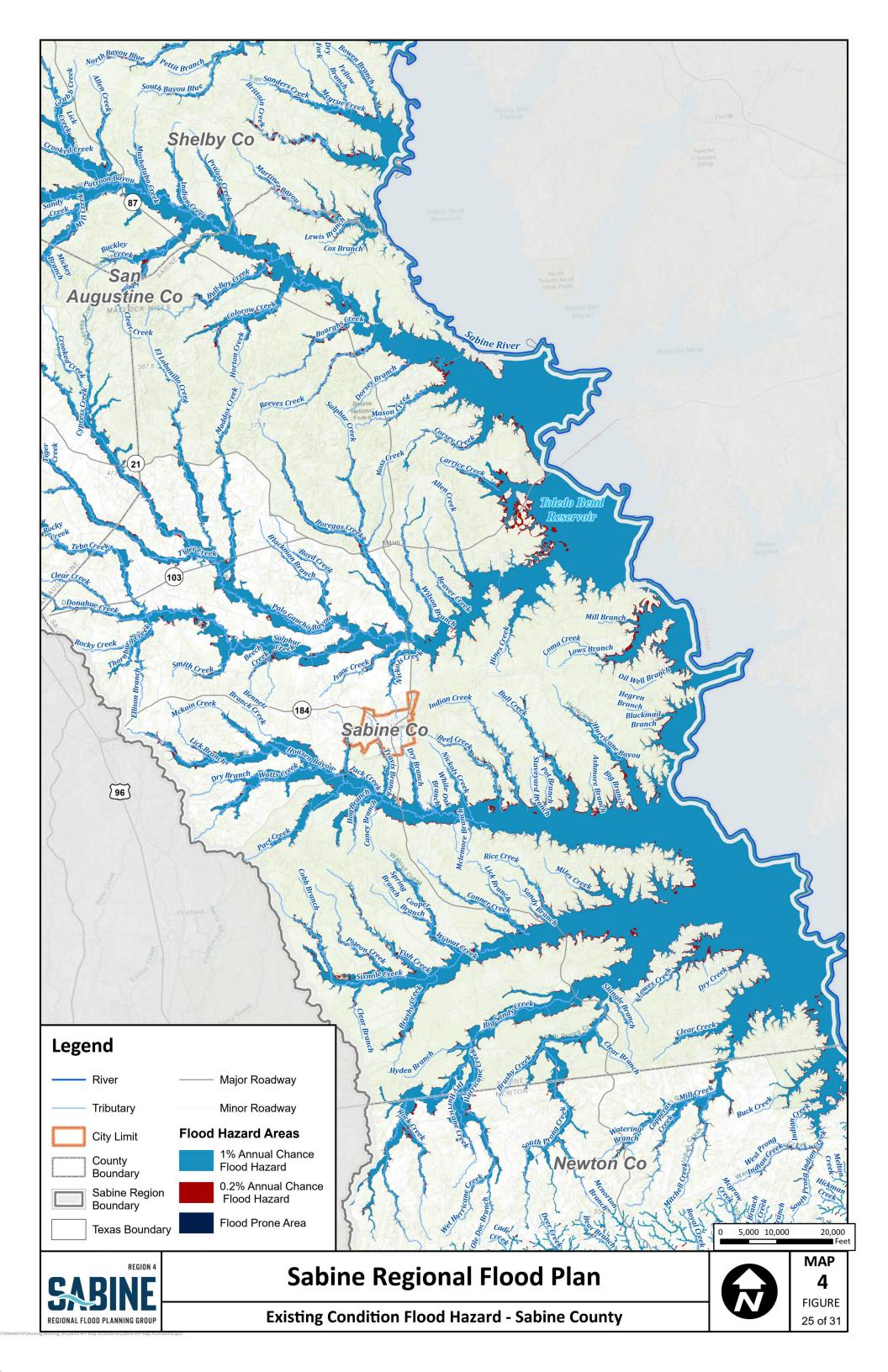
APPENDIX 2-A SUPPORTING MAPS FOR CHAPTER 2 THIS PAGE INTENTIONALLY LEFT BLANK

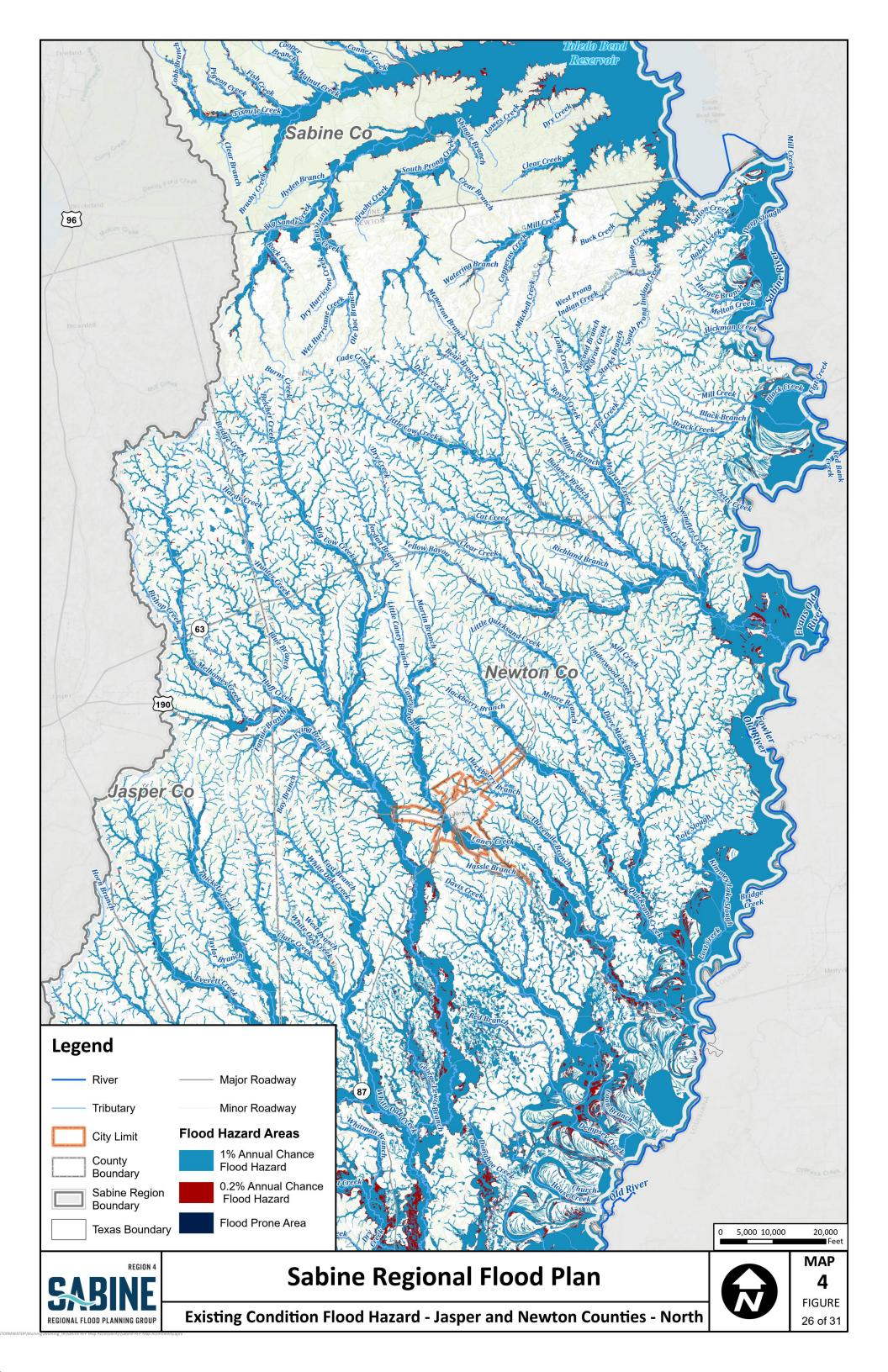


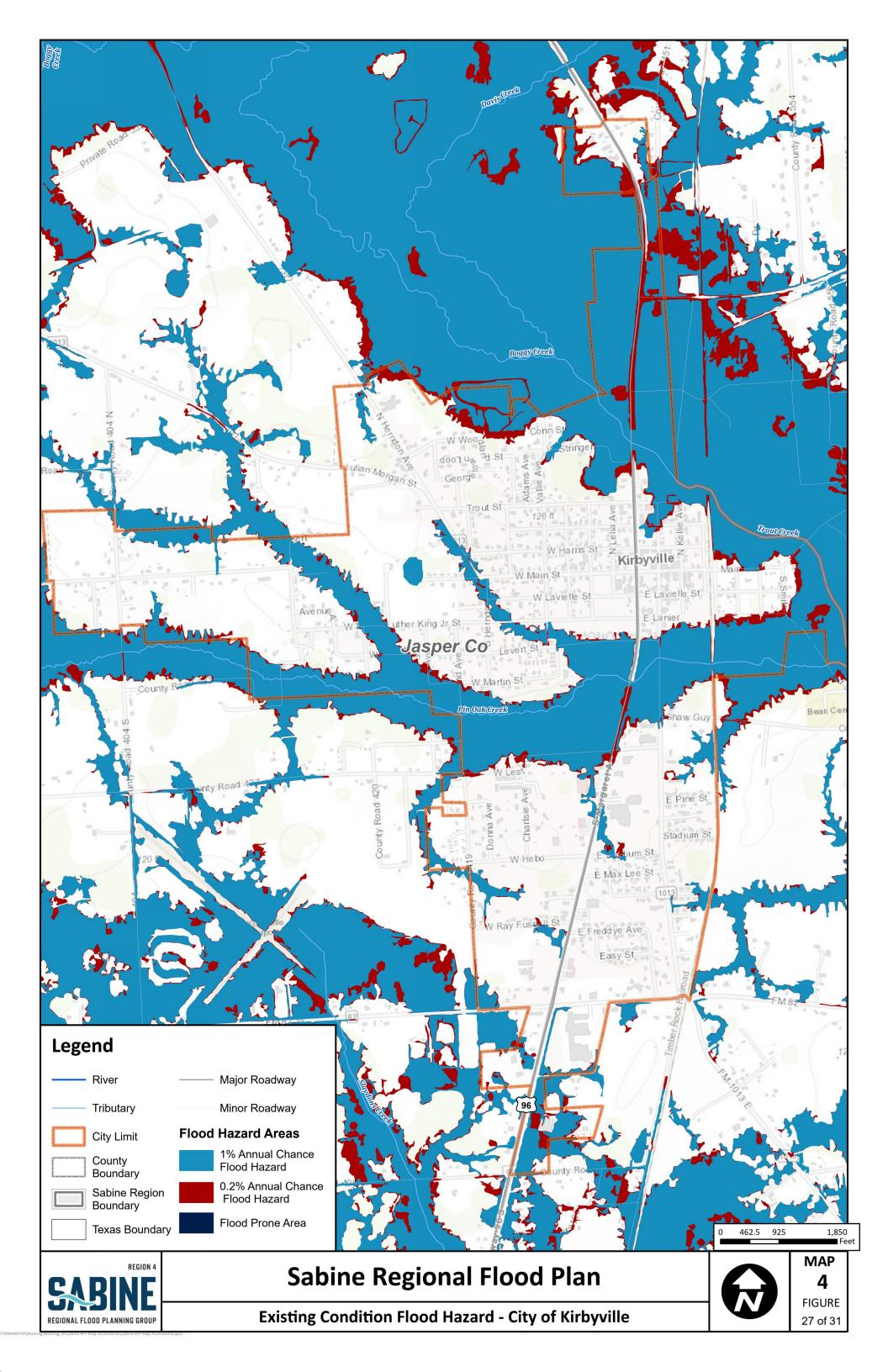


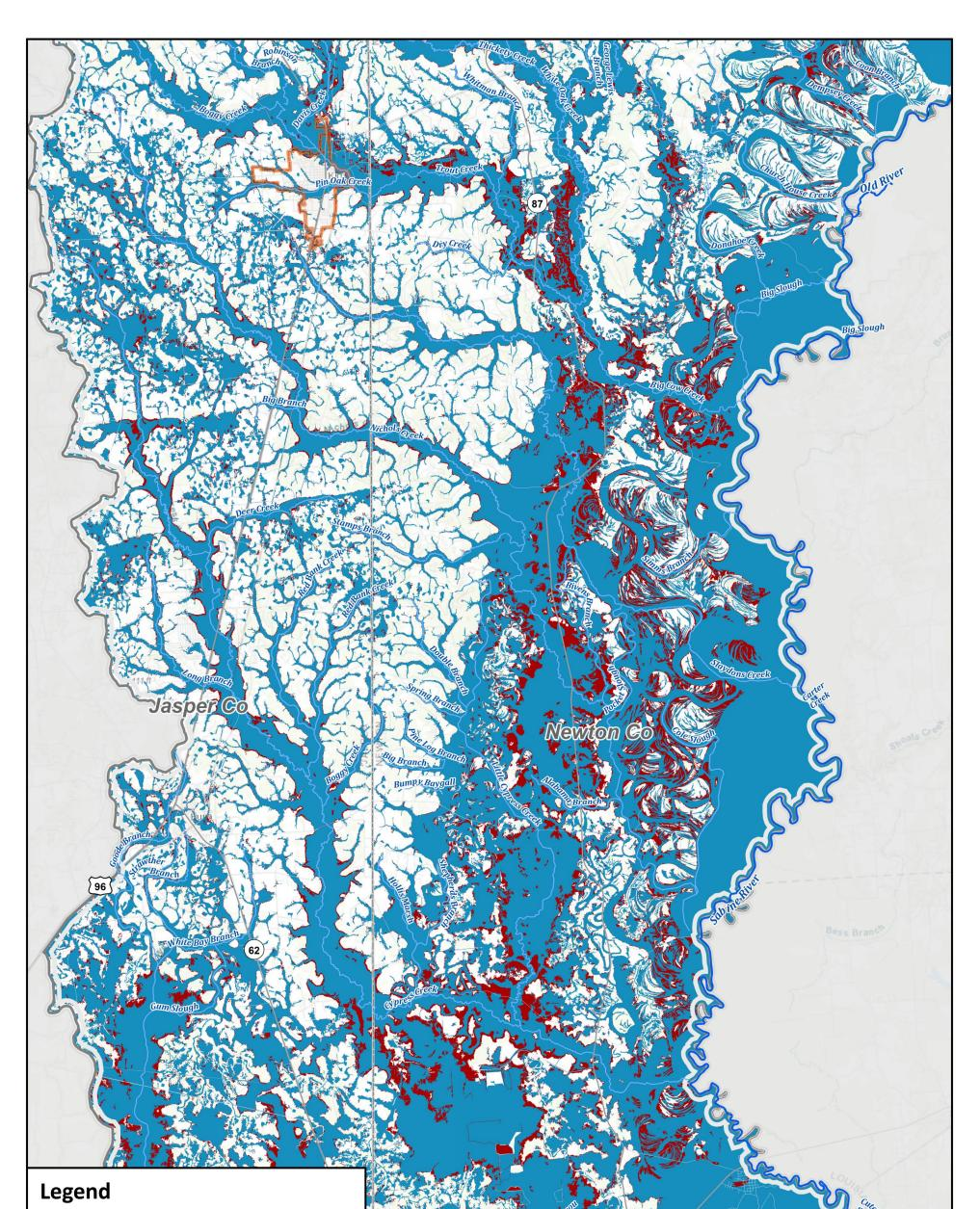




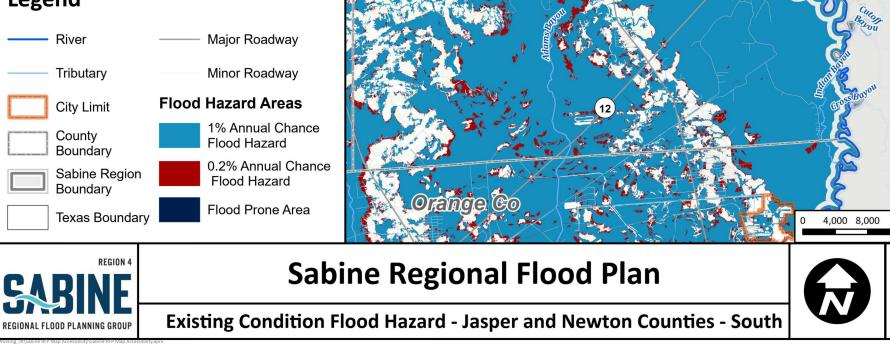












16,000 Feet

MAP

4 FIGURE

28 of 31

